

Park boundary

Main road

Minor road

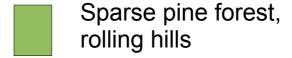
**Track** 

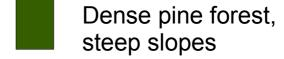
River

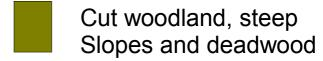
Air field

Fire station

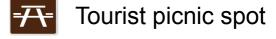








Flat cropland



## STUDENT COPY

Newsfeed event	Action	Score
	A: Conduct a GIS survey of potential risk areas B: Increase education about dangers at picnic sites. C: put Dominic air field on fire alert	
	A: Use fire crews from Benedict station B: cut a control line SW of Angelus river C: Do nothing. The river will act as a natural break	
	A: evacuate Angelus river picnic site B: close main road to Francis C: use air drops on fire outside Benedict	
	A: Cut control line north of Angelus river B: Evacuate Benedict town C: Send smoke jumpers into forest south of Carmel camp	
	A: Put Francis fire crew on alert B: Evacuate Carmel logging camp C: Conduct air drops of fire retardent gel on land south of Carmel camp	
	A: close the main road and track leading to Carmel camp. B: send wildland fire trucks to Carmel camp C: cut control line south of Francis	
	A: evacuate Francis town centre B: close main road across river C: close Dominic airfield	
	A: maintain wetting land at Francis fire B: allow people back into homes in Francis C: reopen main road through Francis	

Total

Newsfeed event	Action	Score
There have been 2 months of hot conditions with no rain. Logging is increasing at the Carmel camp. Winds are light	A: Conduct a GIS survey of potential risk areas B: Increase education about dangers at picnic sites. C: put Dominic air field on fire alert	A – 5 B – 5 C – 5
A small fire has broken out south-east of Benedict	A: Use fire crews from Benedict station B: cut a control line SW of Angelus river C: Do nothing. The river will act as a natural break	A – 5 B – 10 C – 0
Winds have strengthened	A: evacuate Angelus river picnic site B: close main road to Francis C: use air drops on fire outside Benedict	A – 10 B – 5 C – 0
The winds have blown embers and started a spot fire at the picnic site on the Angelus river	A: Cut control line north of Angelus river B: Evacuate Benedict town C: Send smoke jumpers into forest south of Carmel camp	A – 5 B – 0 C – 5
Winds have changed direction, now blowing north	A: Put Francis fire crew on alert B: Evacuate Carmel logging camp C: Conduct air drops of fire retardent gel on land south of Carmel camp	A – 0 B – 10 C – 5
A large fire is burning in the deadwood area south of the Carmel camp. A fire has also started south of Francis town centre.	A: close the main road and track leading to Carmel camp. B: send wildland fire trucks to Carmel camp C: cut control line south of Francis	A – 5 B – 0 C – 10
The fire threatens homes on the outskirts of Francis town. The main road has been cut off. Carmel logging camp has been destroyed.	A: evacuate Francis town centre B: close main road across river C: close Dominic airfield	A – 10 B – 5 C – 0
Rain is forecast.	A: maintain wetting land at Francis fire B: allow people back into homes in Francis C: reopen main road through Francis	A – 10 B – 0 C - 0